#### PHO369861

UNITED STATES DEPARTMENT OF THE INTERIOR NATIONAL PARK SERVICE

## NATIONAL REGISTER OF HISTORIC PLACES

1972

Salem

**DEPOSITORY FOR** SURVEY RECORDS

CITY, TOWN

\_FEDERAL XSTATE \_COUNTY \_LOCAL

STATE

Oregon

97310

RECEIVED JUN 7 1976

¥	and the state of t						
	SEE INSTRUCTIONS IN TYPE ALL ENT	HOW TO	OMPLETE NAT	TONAL R	EGISTER CTIONS	FORMS	
NAME					OHONO		
HISTORIC	SNOWY BUTTE FLOU	R MILL					
AND/OR COM	Butte Creek Mill					1.80 1	TO THE TOTAL THE
LOCAT	ION OF OR 62  MBER PO BOX 561		Yolk The State of	T WORK	And w		for tadi
CITY, TOWN		The state of the s			OT FOR PUB		
CITT, TOWN	Eagle Point		ICINITY OF		congression 4th Dis		T TOTAL TOTAL
STATE	Lagic Tothe		ODE		COUNTY	CITCC	CODE
	Oregon	41		Jackson	1		029
CLASSI	FICATION						We do not be a second
CATEG	ORY OWNERSHIP		STATUS			PRESE	NT USE
DISTRICT	PUBLIC		X.OCCUPIED		AGRICU		MUSEUM
BUILDING(			UNOCCUPIED		ХХсоммі	ERCIAL	PARK
X.STRUCTUR			_WORK IN PROGRESS		EDUCA	TIONAL	PRIVATE RESIDEN
SITE	PUBLIC ACQUIS	SITION	ACCESSIBLE		ENTERT	AINMENT	RELIGIOUS
OBJECT	IN PROCESS		XYES: RESTRICTED		GOVER	NMENT	SCIENTIFIC
	BEING CONSIDERED		YES: UNRESTRICTED		_INDUST	RIAL	_TRANSPORTATION
			_NO		MILITA	RY	_OTHER:
OWNE I	R OF PROPERTY						
STREET & NUM	Peter B. Crandal				ojbijas Rokutu	TOTAL	222.
	PO Box 561						
CITY, TOWN		the first	fall in vertil		ST	ATE	
2 200	Eagle Point	v	ICINITY OF	i kali	0	regon	97524
LOCAT	ION OF LEGAL D	ESCRI	PTION	Y-1			
COURTHOUSE, REGISTRY OF I	e sage na Oto Pilance a particular de la Calaca de		Courthouse				
STREET & NUM		10000	And the second	and got	<del>T</del> an 1		
CITY, TOWN			The state of the s		ST	ATE	ACTIVATE TO
william and the	Medford	ar aine		Devine -	0	regon	97501
REPRES	SENTATION IN E Statewide Invent		NG SURVEYS			intitation of the	un stratus Sent no by Inc substitut

State Parks and Recreation Branch - 525 Trade St.

#### CONDITION

XEXCELLENT

FAIR

\_\_DETERIORATED

\_\_RUINS

CHECK ONE

\_UNALTERED

CHECK ONE

XXORIGINAL SITE

#### DESCRIBE THE PRESENT AND ORIGINAL (IF KNOWN) PHYSICAL APPEARANCE

The Butte Creek Mill is located in Eagle Point, Oregon. First settled in 1851, the town was abandoned the next year due to Indian conflicts. In 1872, a post office was established, along with a hotel, several blacksmith shops, a general store, a merchandize store, and a warehouse. In July of 1872, construction began on the mill. The building was situated on a fairly steep bank on the west side of the creek. There was an old irrigation ditch already on the site that was dug deeper by horse and hand labor.

The original mill was a four-story structure with a daylight basement, the main floor with the grinding floor and shop area, and two upper floors which were probably used for storage. To the north of the mill building were four square storage bins for grain.

As it stands, the main structure is essentially in original condition with only a few minor changes. The basement has a 20" mortared stone retaining wall along the west (street) side, with short wing walls on each side. The structural frame is of 12" to 14" square hand hewn posts and beams, with an elaborate system of 4" x 4" knee and x-bracing, the joinery is mortice and tenon (and lapped), held together with oak pegs.

The grainwas brought down from the second floor through chutes (after it had been scalped and scoured) and was run through the stones. The flour was then sacked. The two interior columns on the first floor have been very carefully hewn and detailed with a chamfer. There is a shed roof in front supported by steel rods to cover the loading dock.

The second floor originally provided storage for the cleaned grain before it was ground, and storage for tools and other equipment. The two interior columns on this floor are also chamfered.

The attic houses the top pulley of the belt and cup system that lifts the grain to the storage bins. The 2" x 6" rough sawn rafters (24" 0.C.) are supported near mid-span by 8" x 8" braces, at right angles to the roof pitch. These braces support an 8" x 8" horizontal girt and rest on the floor girders. There is a small steep ladder from the attic to the roof.

In 1912, an addition was built on the south side to provide for additional storage space and a loading dock area. On the first floor, columns with chamfering similar to the original second floor are used. The roof is extended at the same pitch. The framing uses 2" x 8" studs and 2" x 6" rafters. The siding is about the same size, but is cut with a circular saw rather than whip-sawn as on the original section of the mill. Large posts are used in the basement, but the joints are nailed rather than pegged.

UNITED STATES DEPARTMENT OF THE INTERIOR NATIONAL PARK SERVICE

# NATIONAL REGISTER OF HISTORIC PLACES INVENTORY -- NOMINATION FORM

RECEIVED JUN 7 1978

DATE ENTERED SEP 1 1976

**CONTINUATION SHEET** 

ITEM NUMBER 7

PAGE 1

Another addition was added to the north during the 1930s for frozen food lockers and a meat cutting and packing area. Construction in this section is similar to the earlier addition. Both the 1912 and 1930s additions are compatible with the original building character using similar type materials and detailing. They provide necessary added space for the mill, but also maintain the original architectural integrity.

The structure is in excellent condition except for a small amount of foundation damage and dry rot. The present owner is systematically repairing the damaged areas as needed.

SPECIFIC DAT	· EC	BUILDER/ARCI	UTECT	* F 7
		INVENTION		And a supplied to the supplied of the supplied
_1900-	COMMUNICATIONS	_INDUSTRY	POLITICS/GOVERNMENT	OTHER (SPECIFY)
X1800-1899	COMMERCE	EXPLORATION/SETTLEMENT	PHILOSOPHY	TRANSPORTATION
_1700-1799	-ART	ENGINEERING	_MUSIC	THEATER
1600-1699	XARCHITECTURE	EDUCATION	MILITARY	_SOCIAL/HUMANITARIAN
1500-1599	AGRICULTURE	ECONOMICS	LITERATURE	SCULPTURE
1400-1499	ARCHEOLOGY-HISTORIC	CONSERVATION	_LAW	SCIENCE
PREHISTORIC	ARCHEOLOGY-PREHISTORIC	COMMUNITY PLANNING	LANDSCAPE ARCHITECTURE	RELIGION
PERIOD	AF	REAS OF SIGNIFICANCE CH	IECK AND JUSTIFY BELOW	

STATEMENT OF SIGNIFICANCE

Butte Creek Mill is one of two remaining water-powered mills in Oregon, and is the only mill that grinds flour (Thompson's Mill in Shedd is water-powered, but only grinds animal feeds). The water rights for the mill and the French burr grinding stones date back to 1872. The operation of the mill, the machinery and equipment are essentially the same as in the late 1800s.

In 1872, Adronirum John Daley chose a site on the west bank of Little Butte Creek, approximately 20 miles northeast of Jacksonville and 11 miles northeast of Medford. His father, John W. Daley, Sr. and Eber Emery began construction in July, 1872. The French burr stones and milling equipment were shipped around the horn to Crescent City, California, and brought overland to Little Butte Creek. (An interesting story, that has never been substantiated, surrounds the shipment of the burr stones. Daley supposedly sent his two sons to bring the stones to Eagle Point from Crescent City by wagon. On the return trip, one of the sons was killed in an Indian attack.)

The lumber for the mill was milled from a pine stand located at Butte Falls. The first flour was ground in August, 1873. In the latter part of the 1880s, the mill stones were replaced with roller machinery. A.J. Daley was miller until 1893, when he sold the mill to the Holmes Brothers of Eagle Point.

The Holmes Brothers sold out to the Brandon Brothers in 1916, who operated it until 1920 when they went out of business and Henry Campbell (an Eagle Point banker) acquired the mill. The mill stood idle until 1932, when George Putman purchased the mill and water rights from Campbell's widow. George and his son, Ed, built a smaller addition to the north end and opened a feed store and cold storage plant in the building. Later, George found and repaired the old grinding stones and put them back into operation. George and Ed passed away and George's other son, Frank, took over the mill. Frank operated the mill with great success selling flour to many bakeries in the Willamette Valley. In 1973, Frank sold the mill to Peter Crandall, who presently owns and operates the mill.

	ar-Old Water-Pow d Mail Tribune,			n Valley",
Jewett, Richard. "Old Told	Burrstones Agai ", <u>Medford Mail</u>	n to Turn at <u>Tribune</u> , Apr	Eagle Point Milil 2, 1950.	History actamans
10 GEOGRAPHICAL D		5 1 1835 (175 M 250 ) 195 2 18	DATE OF	STALL BOY FROM F
UTM REFERENCES			181	
A 1 0 5 1 6 6 7 5 ZONE EASTING C	4,710,212,2,5 NORTHING	B ZONE	EASTING 33 / 1	NORTHING SETAN DEPOSES
VERBAL BOUNDARY DESCRIF	PTION			VALITIVE NUTSING INC.
.5.1.19.1	Tunning 1		The East S	o Programme and the second of
	11t 305.		jne.	
LIST ALL STATES AND C	OUNTIES FOR PROPE	RTIES OVERLAPP	ING STATE OR COUNT	Y BOUNDARIES
STATE	CODE	COUNTY		CODE
STATE	CODE	COUNTY		CODE
Mark Wuthridge and Gar ORGANIZATION	ry Moore		DATE	CATTOR SALES
School of Architecture	e, University of	Oregon	April TELEPHO	30, 1976
585 Stonegate		* * * * * * * * * * * * * * * * * * *		343-0074
Eugene,			STATE	97401
12 STATE HISTORIC P	PRESERVATION ATED SIGNIFICANCE CO		R CERTIFICA	TION
NATIONAL	STA	ATE X	LOCAL_	Level of Five Shall
As the designated State Historic Pre hereby nominate this property for in criteria and procedures set forth by t	nclusion in the Nationa	Register and cert		
TITLE State Parks Super	rintendent		DATE	June 1, 1976
OR NPS USE ONLY I HEREBY CERTIFY THAT THIS	PROPERTY IS INCLUDE	D IN THE NATION	AL REGISTER DATE	9/1/7/
DIRECTOR OFFICE OF ARCHEO	OGY AND HISTORIC	PRESERVATION	DATE	9/2/76
A CHANG	GIST PA			
				GPO 888-445

HE SIGNIFICANCE

9 MAJOR BIBLIOGRAPHICAL REFERENCES

#### UNITED STATES DEPARTMENT OF THE INTERIOR NATIONAL PARK SERVICE

# NATIONAL REGISTER OF HISTORIC PLACES INVENTORY -- NOMINATION FORM

FOR NPS USE ONLY

RECEIVED JUN 7 1976

DATE ENTERED SEP 1 1976

**CONTINUATION SHEET** 


ITEM NUMBER 9

PAGE ]

O'Harra, Marjorie. "Putnam Mill Link with Pioneer Days", <u>Medford Mail Tribune</u>, July 16, 1972.

Putnam, Frank (former owner of Butte Creek Mill). Interview, April 3, 1976.

Property Snowy Bu	Jackson	
State Oregon	Working Number 6.7.76.3558	7600 1581
TECHNICAL  Photos/  Maps/		CONTROL OK 6.15.76
		HISTORIAN  accept  3. Growena  1/22/16
	ARCHIT	ECTURAL HISTORIAN  accept Soldhan 6/25/74  ARCHEOLOGIST
		OTHER
		Inventory C. S. A. 740 Review
		REVIEW UNIT CHIEF  Cole  7.1.76
		BRANCH CHIEF
		KEEPER Accept Rettig
National Register Writ Federal Register Entry		



nowy bettle Hill n. Eagle Point, OK Jackson Co. 3. unknown 4.Ca. 1880 5. Mark wuthindye, Engene, OR 6. First and side of original mill building, looking 1. Photo # 1

UNITED STATES DEPARTMENT OF THE INTERIOR
NATIONAL PARK SERVICE

### NATIONAL REGISTER OF HISTORIC PLACES PROPERTY PHOTOGRAPH FORM

FOR NPS USE ONLY
RECIEVED JUN 7 1976
SEP 1 1976
DATE ENTERED

SEE INSTRUCTIONS IN HOW TO COMPLETE NATIONAL REGISTER FORMS

TYPE ALL ENTRIES -- ENCLOSE WITH PHOTOGRAPH

1 NAME

HISTORIC

Snowy Butte Mill

AND/OR COMMON

2 LOCATION

CITY, TOWN

Eagle Point

\_\_\_VICINITY OF

STATE Oregon

COUNTY Jackson

3 PHOTO REFERENCE

PHOTO CREDIT Unknown

DATE OF PHOTO C. 1880

**NEGATIVE FILED AT** 

Mark Wuthridge, Eugene, OR

4 IDENTIFICATION

DESCRIBE VIEW, DIRECTION, ETC. IF DISTRICT, GIVE BUILDING NAME & STREET

РНОТО NO. ]

Front and side of original mill building, looking NE.



1. Inswey bette Hour Mill
2. Eagle Point OR Jackson Co.
3. Mark Wuthridge of Say More
4. 11/75 5. Mark Wuthindge Erigere, Ek. 6. Rear elevation of mill booking NW

UNITED STATES DEPARTMENT OF THE INTERIOR
NATIONAL PARK SERVICE

## NATIONAL REGISTER OF HISTORIC PLACES PROPERTY PHOTOGRAPH FORM

FOR NPS USE ONLY

RECIEVED JUN 7 1976

SEP 1 1976

DATE ENTERED

SEE INSTRUCTIONS IN HOW TO COMPLETE NATIONAL REGISTER FORMS

TYPE ALL ENTRIES -- ENCLOSE WITH PHOTOGRAPH

1 NAME

HISTORIC

Snowy Butte Flour Mill

AND/OR COMMON

2 LOCATION

CITY, TOWN

Eagle Point

\_\_\_\_VICINITY OF

STATE Oregon

COUNTY Jackson

3 PHOTO REFERENCE

PHOTO CREDIT Mark Wuthridge, Gary Moore

DATE OF PHOTO NOV. 1975


NEGATIVE FILED AT Mark Wuthridge, Eugene, OR

4 IDENTIFICATION

DESCRIBE VIEW, DIRECTION, ETC. IF DISTRICT, GIVE BUILDING NAME & STREET Rear elevation of mill, looking NW.



рното по. 2



31. Anowy Butte House Mill 2. Eagle Fraint OR Jockson Co. 3. Mark Wathridge, Bang Krone 4. 11/75 5. Mark Wullindege Freglew OK 6. Interin view of mill, showing Square hand hewn prining and 4x4 kreen knew bracing. 7. Moto #3

TOTAL OF THE

UNITED STATES DEPARTMENT OF THE INTERIOR
NATIONAL PARK SERVICE

### NATIONAL REGISTER OF HISTORIC PLACES PROPERTY PHOTOGRAPH FORM

FOR NPS USE ONLY
RECIEVED

JUN 1 1976

SEP 1 1976

DATE ENTERED

SEE INSTRUCTIONS IN HOW TO COMPLETE NATIONAL REGISTER FORMS

TYPE ALL ENTRIES -- ENCLOSE WITH PHOTOGRAPH

1 NAME

HISTORIC

Snowy Butte Flour Mill

AND/OR COMMON

2 LOCATION

CITY, TOWN

Eagle Point

\_\_\_VICINITY OF

STATE Oregon

on county Jackson

3 PHOTO REFERENCE

PHOTO CREDIT Mark Wuthridge, Gary Moore

DATE OF PHOTO

Nov. 1975

**NEGATIVE FILED AT** 

Mark Wuthridge, Eugene, OR

4 IDENTIFICATION

DESCRIBE VIEW, DIRECTION, ETC. IF DISTRICT, GIVE BUILDING NAME & STREET

рното по. 3

Interior view of mill, showing square hand-hewn framing and  $4 \times 4$  knee bracing.



4 1. Anoung Butte How Mill 2. Eagle Point OK Jackson 3. Merk Westlindge, Dany Moore 4. 11/75 5. Mark Wathindee, Eugene, OR 6. Rear elevation of Mill, to Cooking Yound NW 7. Photo H 4

UNITED STATES DEPARTMENT OF THE INTERIOR
NATIONAL PARK SERVICE

### NATIONAL REGISTER OF HISTORIC PLACES PROPERTY PHOTOGRAPH FORM

FOR NPS USE ONLY

RECIEVED JUN 7 1976

SEP 1 1976

SEE INSTRUCTIONS IN HOW TO COMPLETE NATIONAL REGISTER FORMS

TYPE ALL ENTRIES -- ENCLOSE WITH PHOTOGRAPH

1 NAME

HISTORIC

Snowy Butte Flour Mill

AND/OR COMMON

2 LOCATION

CITY, TOWN

Eagle Point

\_\_\_VICINITY OF

STATE Oregon

COUNTY Jackson

**3 PHOTO REFERENCE** 

PHOTO CREDIT Mark Wuthridge, Gary Moore

DATE OF PHOTO

Nov. 1975

NEGATIVE FILED AT Mark

Mark Wuthridge, Eugene, OR

4 IDENTIFICATION

DESCRIBE VIEW, DIRECTION, ETC. IF DISTRICT, GIVE BUILDING NAME & STREET

Rear elevation of mill, looking toward NW

рното по. 4



2. Eagle Point, OK Jackson Co 3. Mink Warmidge, Day Morre 5. Mark wuthinder, Engens, OR 6. Rear exposure of mill, looking to NW

UNITED STATES DEPARTMENT OF THE INTERIOR
NATIONAL PARK SERVICE

### NATIONAL REGISTER OF HISTORIC PLACES PROPERTY PHOTOGRAPH FORM

FOR NPS USE ONLY

RECIEVED JUN 7 1976

SEP 1 1976

SEE INSTRUCTIONS IN HOW TO COMPLETE NATIONAL REGISTER FORMS

TYPE ALL ENTRIES -- ENCLOSE WITH PHOTOGRAPH

1 NAME

HISTORIC

Snowy Butte Flour Mill

AND/OR COMMON

2 LOCATION

CITY, TOWN

Eagle Point

\_\_\_VICINITY OF

STATE Oregon

COUNTY Jackson

3 PHOTO REFERENCE

PHOTO CREDIT

Mark Wuthridge, Gary Moore

DATE OF PHOTO

Nov. 1975

NEGATIVE FILED AT

Mark Wuthridge, Eugene, OR

4 IDENTIFICATION

DESCRIBE VIEW, DIRECTION, ETC. IF DISTRICT, GIVE BUILDING NAME & STREET

Rear exposure of mill, looking to northwest

рното по. 5



Anny Butte Hom Mill 2. Eagle Point, OK Jackson Co. 3. Mark Wathridge, Sany Moore 5. Mark Wathridge Eregan, OK 6. Front of mill, looking Fast. 7. Noto #6

JIJILK SE

UNITED STATES DEPARTMENT OF THE INTERIOR NATIONAL PARK SERVICE

### NATIONAL REGISTER OF HISTORIC PLACES PROPERTY PHOTOGRAPH FORM

FOR NPS USE ONLY

RECIEVED JUN 7 1976

SEP 1 1976

SEE INSTRUCTIONS IN HOW TO COMPLETE NATIONAL REGISTER FORMS

TYPE ALL ENTRIES -- ENCLOSE WITH PHOTOGRAPH

1 NAME

HISTORIC

Snowy Butte Flour Mill

AND/OR COMMON

2 LOCATION

CITY, TOWN

Eagle Point

\_\_\_VICINITY OF

STATE Oregon

DATE ENTERED

COUNTY Jackson

**3 PHOTO REFERENCE** 

PHOTO CREDIT Mark Wuthridge, Gary Moore

DATE OF PHOTO N

Nov. 1975

NEGATIVE FILED AT Mark Wuthridge, Eugene, OR

4 IDENTIFICATION

DESCRIBE VIEW, DIRECTION, ETC. IF DISTRICT, GIVE BUILDING NAME & STREET Front of mill, looking East.

РНОТО NO.



D1. Snowy Statte Hom Mill 2. Eagle Point Of Juhan Co. 3. Mark Waltenidge, Dany Morre 5. Mark Wuthinden, Eugen, OR 6. First of Mill straning original Structure as Swadditin — looking S.F. Photo #7 PROPERTY OF THE NATIONAL REGISTER

> UNITED STATES DEPARTMENT OF THE INTERIOR NATIONAL PARK SERVICE

#### NATIONAL REGISTER OF HISTORIC PLACES PROPERTY PHOTOGRAPH FORM

FOR NPS USE ONLY RECIEVED JUN 7 1976 SEP 1 1976

SEE INSTRUCTIONS IN HOW TO COMPLETE NATIONAL REGISTER FORMS TYPE ALL ENTRIES -- ENCLOSE WITH PHOTOGRAPH

NAME

HISTORIC

Snowy Butte Flour Mill

AND/OR COMMON

**LOCATION** 

CITY, TOWN

Eagle Point

\_VICINITY OF

0regon STATE

DATE ENTERED

COUNTY Jackson

**PHOTO REFERENCE** 

PHOTO CREDIT Mark Wuthridge, Gary Moore

Nov. 1975 DATE OF PHOTO

Mark Wuthridge, Eugene, OR **NEGATIVE FILED AT** 

**IDENTIFICATION** 

DESCRIBE VIEW DIRECTION FTC IF DISTRICT GIVE BUILDING NAME & STREET

Front of Mill, showing original structure and SW addition - looking SE.

PHOTO NO



8. Anowey Butte How Mill 2. Engle Point OR Jackson Co. 3. Mark Wuthing Day More 4. 11/75 5. Mark Wuthridge Eugene Ox 6. Front elwatin of mill showing original mill and small section of 5 Waddetsin, looking SF 7. Mosto H 8

1976

> UNITED STATES DEPARTMENT OF THE INTERIOR NATIONAL PARK SERVICE

#### NATIONAL REGISTER OF HISTORIC PLACES PROPERTY PHOTOGRAPH FORM

FOR NPS USE ONLY RECIEVED JUN 7 1976 1976 SEP 1

SEE INSTRUCTIONS IN HOW TO COMPLETE NATIONAL REGISTER FORMS TYPE ALL ENTRIES -- ENCLOSE WITH PHOTOGRAPH

**NAME** 

HISTORIC

Snowy Butte Flour Mill

AND/OR COMMON

**LOCATION** 

CITY, TOWN

Eagle Point

VICINITY OF

Oregon STATE

DATE ENTERED

COUNTY Jackson

**PHOTO REFERENCE** 

PHOTO CREDIT

Mark Wuthridge, Gary Moore

DATE OF PHOTO

Nov. 1975

**NEGATIVE FILED AT** 

Mark Wuthridge, Eugene, OR

**IDENTIFICATION** 

DESCRIBE VIEW, DIRECTION, ETC. IF DISTRICT, GIVE BUILDING NAME & STREET

PHOTO NO.

Front elevation of mill, showing original mill and small section of SW addition, looking SE.

GPO 892-454



91. Aronn Butle Flow Mill

2. Eagle Point, OR

3. Mark Wuthridge, Hang Knore

4. 11/75

5. Mark Wuthridge Eughn, OK

6. Rear Elwatin of NE addition

To mill looking N.

7. photo H. G

UNITED STATES DEPARTMENT OF THE INTERIOR
NATIONAL PARK SERVICE

#### NATIONAL REGISTER OF HISTORIC PLACES PROPERTY PHOTOGRAPH FORM

FOR NPS USE ONLY

RECIEVED JUN 7 1976

SEP 1 1976

SEE INSTRUCTIONS IN HOW TO COMPLETE NATIONAL REGISTER FORMS

TYPE ALL ENTRIES -- ENCLOSE WITH PHOTOGRAPH

1 NAME

HISTORIC

Snowy Butte Flour Mill

AND/OR COMMON

2 LOCATION

CITY, TOWN

Eagle Point

\_\_VICINITY OF

STATE Oregon

COUNTY Jackson

3 PHOTO REFERENCE

PHOTO CREDIT Mark Wuthridge, Gary Moore

DATE OF PHOTO NOV. 1975

NEGATIVE FILED AT Mark Wuthridge, Eugene, OR

4 IDENTIFICATION

DESCRIBE VIEW, DIRECTION, ETC. IF DISTRICT, GIVE BUILDING NAME & STREET

Rear elevation of NE addition to mill, looking north.

рното по. 9



2. Eagle Point, OK Jackson 3. Mark Wartinger, Day Moore 4. 11/75 5. Mark Wuthridge Euglie Ok 6. Rear and 5w elevation of mill drowing signish Structure and beth addition, looking N. Form No. 10-301a (Rev. 10-74)

UNITED STATES DEPARTMENT OF THE INTERIOR
NATIONAL PARK SERVICE

## NATIONAL REGISTER OF HISTORIC PLACES PROPERTY PHOTOGRAPH FORM

FOR NPS USE ONLY

RECIEVED

JUN 7 1976

DATE ENTERED

SEP 1 1976

SEE INSTRUCTIONS IN HOW TO COMPLETE NATIONAL REGISTER FORMS

TYPE ALL ENTRIES -- ENCLOSE WITH PHOTOGRAPH

1 NAME

HISTORIC

Snowy Butte Flour Mill

AND/OR COMMON

Butte Creek Mill

2 LOCATION

CITY, TOWN

Eagle Point

\_\_\_VICINITY OF

STATE Oregon

COUNTY Jackson

3 PHOTO REFERENCE

PHOTO CREDIT

Mark Wuthridge, Gary Moore

DATE OF PHOTO NOV. 1975

**NEGATIVE FILED AT** 

Mark Wuthridge - Eugene, Oregon

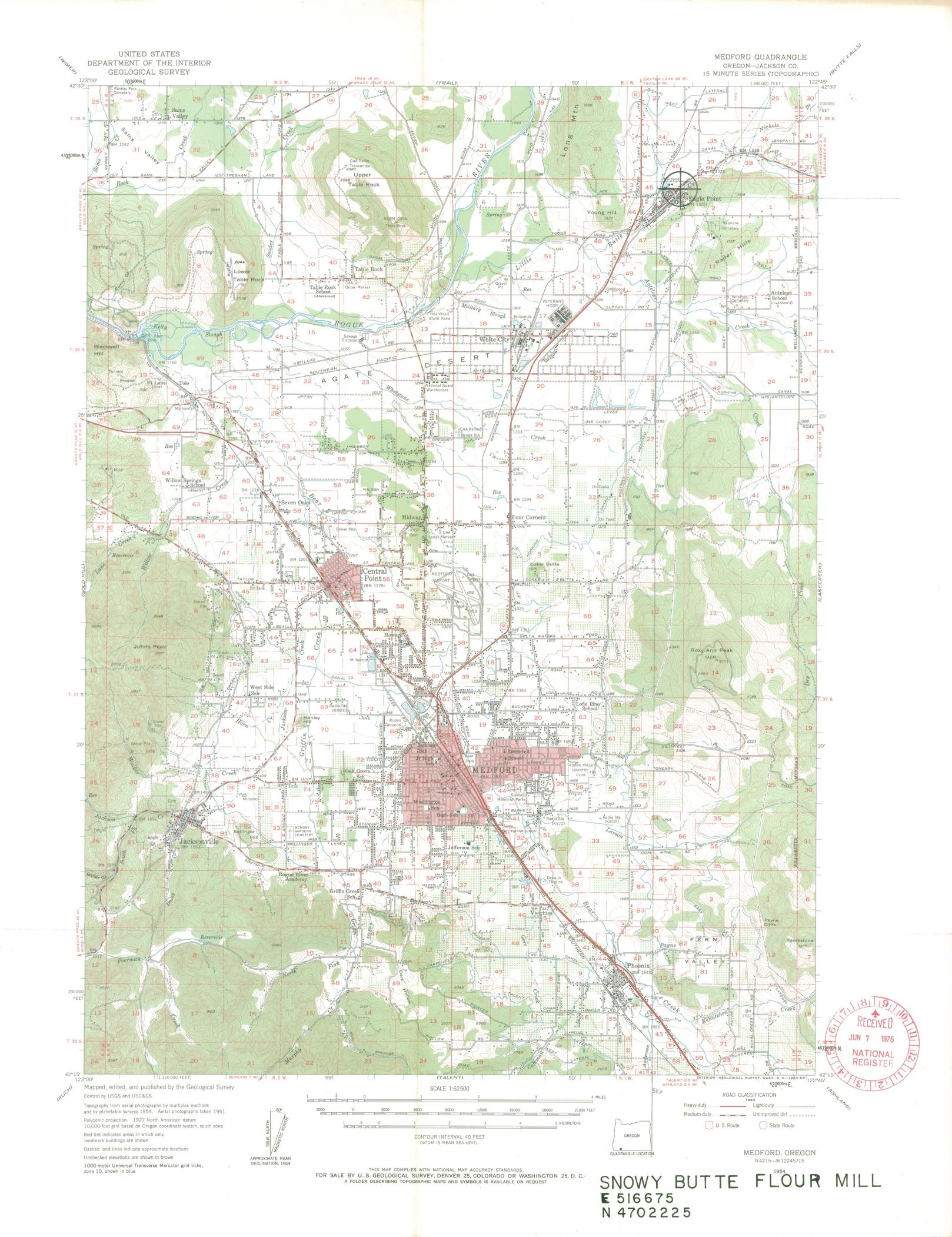
4 IDENTIFICATION

DESCRIBE VIEW, DIRECTION, ETC. IF DISTRICT, GIVE BUILDING NAME & STREET

рното по. 10

Rear and SW elevation of mill, showing original structure and north addition, looking North.

GPO 892-454



Form No. 10-301 (Rev. 10-74)

UNITED STATES DEPARTMENT OF THE INTERIOR
NATIONAL PARK SERVICE

### NATIONAL REGISTER OF HISTORIC PLACES PROPERTY MAP FORM

FOR NPS USE ONLY

RECEIVED JUN 7 1976

DATE ENTERED SEP 1 1976

SEE INSTRUCTIONS IN HOW TO COMPLETE NATIONAL REGISTER FORMS

TYPE ALL ENTRIES -- ENCLOSE WITH MAP

1 NAME

HISTORIC Snowy Butte Flour Mill

AND/OR COMMON

Butte Creek Mill

2 LOCATION

CITY. TOWN Eagle Point

VICINITY OF

COUNTY Jackson

STATE Oregon

3 MAP REFERENCE

SOURCE

USGS Topographical, Medford, Oregon quadrangle

SCALE

1:62500

DATE 1954

**4 REQUIREMENTS** 

TO BE INCLUDED ON ALL MAPS

- 1. PROPERTY BOUNDARIES
- 2. NORTH ARROW
- 3. UTM REFERENCES

Ope 10 P. Harring 3/8/76

BUTTE CREEK MILL STONE GROUND FLOUR & CORNMEAL BOX 5G1 EAGLE POINT, ORE. 97524 PHONE 826-3531

Mr. David G. Talbot State Parks Superintendent Highway Building Salem, Oregon Narch 5, 1976

RECEIVED

JUN 7

NATIONAL

REGISTER

Dear Mr. Talbot,

97310

I am in reciept of your letter of March 3, 1976 notifying me that my property The Butte Creek Mill, Eagle Point, Oregon has been recommended for nomination to the National Historical Register.

J concur with this action wholeheartedly and urge you to expidite this matter with all diligence. The reason for this haste is that there is presently an attempt by two local irrigation districts, via the Oregon State Water Resources Board, to have the 104 year old water rights of this mill invalidated. This matter is of great concern to me and is totally unjustified.

It seems to me that our Bicentennial Year is an appropiate time to put the mill on the National Register. Perhaps this will be of significance in protecting the mill and its water right.

Peter B. Crandall

"GATEWAY TO THE LAKES"

City of Eagle Point

P.O. Box 164 OREGON 826-4212

March 9, 1976

97524

Robert C. Moore, Administrator Nita Gosnell, Recorder



Oregon State Highway Division Highway Building Salem, Oregon 97310

Attention: David G. Talbot

State Parks Superintendent

Dear Mr. Talbot,

Bob G. Kimmel, Mayor

A. E. Mitchell, Council Pres.

It is with a great amount of pride and gratitude to hear that the Butte Creek Mill, in Eagle Point, has been nominated by the State Advisory Committee on Historic Preservation.

The City of Eagle Point is in the process of establishing a Historic zone overlay in the area of the Butte Creek Mill and with the possibility of the Butte Creek Mill becoming a Historic place will help emphasize the need to preserve a buffer zone adjacent to this particular site.

On behalf of the City of Eagle Point we wish to thank the State Advisory Committee and also the State Park Department for their consideration and assistance.

If we may be of any assistance in any way, please do not hesitate to contact us.

Sincerely.

Bob G. Kimmel

Mayor

Robert C. Moore City Administrator LAW OFFICES OF

### VAN DYKE & DUBAY

FRANK J. VAN DYKE JOHN L. DUBAY PATRICK G. HUYCKE 110 EAST SIXTH STREET MEDFORD, DREGON 97501 (503) 779-8181

April 1, 1976

Dr. William Murtagh
Keeper of Mational Register
of Mistoric Sights and Places
Department of the Interior
18th and C Morthwest
Washington, D.C. 20005



Re: Designation of Eagle Point Mill, Eagle Point, Oregon, as a historic building.

Dear Dr. Murtagh:

Your attention is called to the fact that the present owners of the Eagle Point Mill, Eagle Point, Oregon, Mr. and Mrs. Peter B. Crandall, are currently involved in litigation before the Oregon Water Resources Director over their claimed right to 40 second feet of the waters of Little Butte Creek which runs past their mill as against the rights of the Medford Irrigation District and the Rogue River Valley Irrigation District which claim that the Crandalls are only entitled by law to approximately 23 second feet of water down the bed of Little Butte Creek for the use of the Eagle Point Mill.

The merits of this legal proceeding is not a matter of concern here except as it points up the fact that neither Mr. or Mrs. Crandall, nor either of the irrigation districts, should be involved in any activities which might affect the rights of the other in this current legal controversy. It is our understanding of Oregon Law that properties, which are nationally designated as historic sights, are entitled to certain tax advantages and also are given certain preferential rights under federal law. It is a fact that Mr. Crandall, at least, has undertaken to use the media of radio, television and newspapers to undertake to advance his cause on the grounds that it is a historic sight.

While the two irrigation districts, representing many thousands of waters users and many thousands of acres of land of the fertile Rogue River Valley, have not wished to become involved in public debate, or a media battle, with reference to the respective merits of the two positions, the irrigation districts are forced to request the status quo be maintained until the current controversy is settled by the administrative agency having jurisdiction. The irrigation districts were unaware of the approval to this project given by the

Dr. William Murtagh April 1, 1976 Page -2-

da

Oregon Historic Sights Commission. While we have no objection the the ultimate designation, we oppose the designation at present because of its possible use in our case.

You are therefore requested to delay a determination of the designation until after the current legal controversy is concluded. Your understanding and helpfulness in this regard will be most appreciated.

Sincerely,

Frank J. Van Dyke

of Attorneys for the Medford Irrigation District and Rogue River Valley Irrigation

District

cc: Mark O. Hatfield, U. S. Senator Robert Packwood, U. S. Senator James Weaver, U. S. Congressman

banes weaver, or bring

.1.

.5

The Landson Breston of the

may are for the



United States Department of the Interior

NATIONAL PARK SERVICE WASHINGTON, D.C. 20240

H34-PR

Mr. Frank J. Van Dyke Van Dyke and DuBay 110 East Sixth Street Medford, Oregon 97501

Dear Mr. Van Dyke:



Thank you for your letter of April 1, 1976, concerning Butte Creek Mill in Jackson County, Eagle Point, Oregon. We have not received the nomination forms for this property from the State of Oregon. May we suggest that you consult the State Historic Preservation Officer for Oregon: Mr. David Talbot, State Parks and Recreation, 525 Trade Street SE., Salem, Oregon 97310. The State legal advisor will decide if the nomination at this time would have any effect upon the pending litigation.

We are enclosing leaflets on the National Register and the related grants-in-aid programs for your information. Listing in the National Register is Federal recognition that a property possesses historic values and is worthy of preservation. Inclusion of a property on the Register insures that the Advisory Council on Historic Preservation is given an opportunity to review and comment upon any undertaking licensed, funded, or executed by a Federal agency that may affect the property. In addition, preservation projects on properties listed in the National Register, in accordance with an approved State Historic Preservation Plan, can qualify for either acquisition or development grants-in-aid.

Listing has no other effect on the property; it does not affect, in any manner, the range of actions an owner could take, as long as there is no Federal involvement; and it gives no governmental unit any authority or control over the property, its use, or disposition.

We hope this information will be useful to you. If you have any additional questions, please feel free to consult with us.

Sincerely yours,

marlse t. Herrington (Egd.)

for

William J. Murtagh Keeper of the National Register

Enclosures

cc: Honorable Mark O. Hatfield United States Senate Washington, D.C. w/cy inc cc: Mr. David G. Talbot
State Parks and Recreation
525 Trade Street SE.



### ROBERT W. STRAUB GOVERNOR

F. B. KLABOE Administrator and State Highway Engineer

# OREGON STATE HIGHWAY DIVISION

525 TRADE STREET, SE

SALEM, OREGON 97310

May 3, 1976

Dr. William J. Murtagh, Keeper The National Register of Historic Places National Park Service Department of the Interior 18th and C Streets, NW Washington, DC 20240

Attention: Charles Herrington, Chief of Registration

Dear Dr. Murtagh:

On the recommendation of the State Advisory Committee on Historic Preservation, I wish to nominate the Snowy Butte Flour Mill, Eagle Point, Jackson County, Oregon to the National Register of Historic Places.

The current owner of the property is aware of the nomination. The appropriate forms bearing my signature are enclosed.

Very truly yours,

David G. Talbot

State Parks Superintendent

RS:ko

Enc.



#### ENTRIES IN THE NATIONAL REGISTER

STATE OREGON

Date Entered SEP 1 1976

Name

Location

Snowy Butte Flour Mill

Eagle Point Jackson County

### Also Notified

Hon. Mark O. Hatfield Hon. Bob Packwood Hon. Jim Weaver Regional Director, Pacific

Northwest Region

State Historic Preservation Officer Mr. David G. Talbot State Parks Superintendent 525 Trade St. SE Salem, Oregon 97310

PR MMott/row

9/7/76

ARCHITECTURAL STYLE: Vernacular

architect/m.builder:

landscape/garden designer:

interior decorator:

engineer:

artist/artisan:

builder/contractor: (2)

John W. Daley, Sr. Eber Emery (3)

ETHNIC GROUP:

NAMES:

events Brandon Bros - 3 1916

(label role

appropriate date)

institutional

DATES:

DATE OF CONSTRUCTION (Specific date or 1/4 of century):  $^{\lor}$  1/8 7 2

DATE(S) OF "MAJOR" ALTERATIONS: 1912 1930 - 1939

1885-89 (roller machinery)

HISTORICALLY SIGNIFICANT DATE(S): 1872 - present

SOURCE: (OF NOMINATION)

PRIVATE

LOCAL GOV"T

MUNICIPAL COUNTY

FEDERAL AGENCY:

ACREAGE: (to nearest tenth of an acre) /- 1.5

COMMENTS: (include architectural information here)

board and bottom,

description frame, \ 315 stones nectangular gabbel roof subine,

1-21/2 stones over light besenbert front pent roof, & & 1912 south addition under roof extension, north addition; much original equipment, & including 1872 burn granding stones, Vernacular

SIGNIFICANCE: (maximum two sentences)

One of state's two remaining water-powered mills; machinery essentially intact and operable.

ARCHITECTURAL STYLE: Vernacular

architect/m.builder:

landscape/garden designer:

interior decorator:

engineer:

artist/artisan:

builder/contractor: (2)

John W. Daley, Sr. Eber Emery (3

ETHNIC GROUP:

NAMES:

personal A. J. Daley - 1st owner 1872 Holmes Bros. - 2nd owner, 1893 events Brandon Bros - 3 1916

(label role

appropriate date)

institutional

DATES:

DATE OF CONSTRUCTION (Specific date or 1/4 of century): \$\mathbb{N}72\$

DATE(S) OF "MAJOR" ALTERATIONS: 1912 1930 - 1939 1885 - 89 (roller machinery) HISTORICALLY SIGNIFICANT DATE(S): 1872 - polount

SOURCE: (OF NOMINATION)

PRIVATE

LOCAL GOV"T

MUNICIPAL

ACREAGE: (to nearest tenth of an acre) /- 1.5

COMMENTS: (include architectural information here)

board and portugation of sections,

description frame, 345 stories over tigh basement front pent roof, & 1912 south addition under roof extension, north addition; much original equipment, & including 1872 burn grinding stones, Vernacular

### SIGNIFICANCE: (maximum two sentences)

Buthe breek mel is one of two remaining water-powered mills in essentially and the my mill that grinds flow the mills uperation, machinery have guipment have remained essentially uncharged some the 1886's e intact and operable. unchanged since the 1880's infact and operable.

		(MR) DOE	
		SEP 1 1970	6
NAME AS IT	APPEARS IN FEDERAL REGISTE	ER: Snowy Butte Flour Mill	
OTHER 1	1		
LOCATION;			
STREET & NUMBER	off OR 62		
CITY. TOWN Eagle		CONGRESSIONAL DISTRICT 4th	
STATE Oregon	41	COUNTY code Jackson 029	
OWNER OF P	ROPERTY: (Circle)	PRIVATE STATE LOCAL GOV'T MUNICIPAL COUNTY OTHER	
ADMIN	ISTRATOR(underline) F	PEDERAL (AGENCY NAME):	
	NPS REGION: (CIRCLE)	N.ATLANTIC MID ATLANTIC SOUTHEAST MIDWEST	
		SOUTHWEST ROCKY MOUNTAIN WEST PACIFIC NORTHWEST	
FEATURES:		unknown -6	
	30.7.	_Interior, exterior, environs not intact-0	
CON	EXCELLENT _GOOD	DETERIORATEDUNALTEREDORIGINAL SITERUINSALTEREDMOVED	
	FAIR		
AC	CESS - Yes-restricted		
		Yes-unrestricted No access Unknown	
hi	•	Yes-unrestricted No access Unknown	
hi	storic district?	YES NO STER HISTORIC DISTRICT? YES NO	
hi	storic district?	YES NO STER HISTORIC DISTRICT? YES NO	
	storic district?  WITHIN NATIONAL REGIS  IF YES,  WITHIN NATIONAL HISTO  IF YES,	YES NO STER HISTORIC DISTRICT? YES NO NAME: ORIC LANDMARK? YES NO	
	storic district?  WITHIN NATIONAL REGIS  IF YES,  WITHIN NATIONAL HISTO  IF YES,	YES NO STER HISTORIC DISTRICT? YES NO NAME: ORIC LANDMARK? YES NO	
ADAPTIVE I	storic district?  WITHIN NATIONAL REGIS  IF YES,  WITHIN NATIONAL HISTO  IF YES,	YES NO STER HISTORIC DISTRICT? YES NO NAME: ORIC LANDMARK? YES NO NAME: NO Saved? YES NO	
ADAPTIVE I	within national regis if yes, within national historif yes, within national historif yes, USE: yes  (S): (use vocabulary word)	YES NO  STER HISTORIC DISTRICT? YES NO  NAME:  ORIC LANDMARK? YES NO  NAME:  NO Saved? YES NO	
ADAPTIVE 1	storic district?  WITHIN NATIONAL REGIS  IF YES,  WITHIN NATIONAL HISTO  IF YES,  USE: YES	YES NO  STER HISTORIC DISTRICT? YES NO  NAME:  ORIC LANDMARK? YES NO  NAME:  NO Saved? YES NO	
ADAPTIVE I	within national regis if yes, within national historif yes, within national historif yes, USE: yes  (S): (use vocabulary word then- mill (	YES NO STER HISTORIC DISTRICT? YES NO NAME: ORIC LANDMARK? YES NO NAME: Saved? YES NO dis)	
ADAPTIVE I	within national regis if yes, within national historif yes, within national historif yes, USE: yes  (S): (use vocabulary word then- mill (file now- mill (file	YES NO STER HISTORIC DISTRICT? YES NO NAME: ORIC LANDMARK? YES NO NAME: Saved? YES NO dis)	
ADAPTIVE 1	within national regis if yes, within national historif yes, within national historif yes, USE: yes  (S): (use vocabulary word then- mill (file now- mill (file	YES NO STER HISTORIC DISTRICT? YES NO NAME: ORIC LANDMARK? YES NO NAME: Saved? YES NO dis)	
ADAPTIVE I	within national regis if yes, within national historif yes, within national historif yes, USE: yes  (S): (use vocabulary word then- mill (fill now-mill (fill E:	STER HISTORIC DISTRICT? YES NO  PARIC LANDMARK? YES NO  Saved? YES NO  dis)  Moun	
ADAPTIVE I	within national regis if yes, within national history if yes, USE: YES  (S): (use vocabulary word then- mill (f) now- now- Therefistoric	YES NO STER HISTORIC DISTRICT? YES NO NAME: ORIC LANDMARK? YES NO NAME: Saved? YES NO dis)	
ADAPTIVE I FUNCTION  SIGNIFICANC  ARCHEOLOGY ARCHEOLOGY AGRICULTURE	within National Regis IF YES, WITHIN NATIONAL HISTO IF YES, USE: YES  (S): (use vocabulary word then- mill (f)  now- mill (f)	STER HISTORIC DISTRICT? YES NO  NAME:  DRIC LANDMARK? YES NO  NO Saved? YES NO  As)  Moun  LANDSCAPE ARCHITECTURE _RELIGION	
ADAPTIVE I FUNCTION  GARCHEOLOGY AGRICULTUR ARCHITECTUR ART	within National regis if Yes, within National histority yes, USE: YES  (S): (use vocabulary word then- mill (f) now- now- reference —conservation ECONOMICS	STER HISTORIC DISTRICT? YES NO NAME:  ORIC LANDMARK? YES NO NAME:  NO Saved? YES NO  dis)  LANDSCAPE ARCHITECTURERELIGION	
ADAPTIVE I FUNCTION  SIGNIFICANC  ARCHEOLOGY ARCHEOLOGY ARCHITECTUR ART COMMERCE	within National regis IF YES, WITHIN NATIONAL HISTO IF YES, USE: YES  (S): (use vocabulary word then- mill ()  now- mill ()  reconomics ECONOMICS EDUCATION ENGINEERING EXPLORATION	TER HISTORIC DISTRICT? YES NO  STER HISTORIC DISTRICT? YES NO  PRIC LANDMARK? YES NO  Saved? YES NO  Sayed? YES NO  LANDSCAPE ARCHITECTURERELIGION	
ADAPTIVE I FUNCTION  SIGNIFICANC  ARCHEOLOGY  ARCHITECTUR  ARCHITECTUR  ART	within National regis IF YES, WITHIN NATIONAL HISTO IF YES, USE: YES  (S): (use vocabulary word then- mill ()  now- mill ()  reconomics ECONOMICS EDUCATION ENGINEERING EXPLORATION	STER HISTORIC DISTRICT? YES NO  STER HISTORIC DISTRICT? YES NO  PORIC LANDMARK? YES NO  Saved? YES NO  Sales  LANDSCAPE ARCHITECTURE RELIGION — entertainment — health — recreation — settlement — socio/cultural	